FSA INFO PACKET





2023 Program Year

Map Created July 18, 2022

Farm 2251



FARM: 2251

Oklahoma U.S. Department of Agriculture

Farm Service Agency

Prepared: 10/28/22 7:42 AM **Crop Year:** 2023

Kay

Report ID: FSA-156EZ

Abbreviated 156 Farm Record

Page: 1 of 2

DISCLAIMER: This is data extracted from the web farm database. Because of potential messaging failures in MIDAS, this data is not guaranteed to be an accurate and complete representation of data contained in the MIDAS system, which is the system of record for Farm Records.

Operator Name Farm Identifier

,

Farms Associated with Operator:

1968, 3873, 5528, 6774, 7507, 7795, 7801, 8052, 9632, 9662, 10888, 11480, 11544, 11990

ARC/PLC G/I/F Eligibility: Eligible

CRP Contract Number(s): None

Farmland	Cropland	DCP Cropland	WBP	WRP	EWP	CRP Cropland	GRP	Farm Status	Number of Tracts
79.15	73.68	73.68	0.0	0.0	0.0	0.0	0.0	Active	1
State Conservation	Other Conservation	Effective DCP Cropland	Double Cropped	MPL/FWP					
0.0	0.0	73.68	0.0	0.0					
				ARC/PLO	;				
PLC		ARC-CO	ARC-I	C	PLC-Def	fault	ARC-CO-Defau	ılt	ARC-IC-Default
WHEA	AT	NONE	NONE		NON	E	NONE		NONE

Crop	Base Acreage	PLC Yield	CCC-505 CRP Reduction
WHEAT	73.68	34	0.00

Total Base Acres: 73.68

Tract Number: 806 Description E SE 11-25-2W

FSA Physical Location : Kay, OK ANSI Physical Location: Kay, OK

BIA Range Unit Number:

HEL Status: NHEL: no agricultural commodity planted on undetermined fields

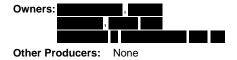
Wetland Status: Tract contains a wetland or farmed wetland

WL Violations: None

Farmland	Cropland	DCP Cropland	WBP	WRP	EWP	CRP Cropland	GRP
79.15	73.68	73.68	0.0	0.0	0.0	0.0	0.0
State Conservation	Other Conservation	Effective DCP Cropland	Double Cropped		MPL/FWP		
0.0	0.0	73.68	0.0		0.0		

Crop	Base	PLC	CCC-505
	Acreage	Yield	CRP Reduction
WHEAT	73.68	34	0.00

Total Base Acres: 73.68





FARM: 2251

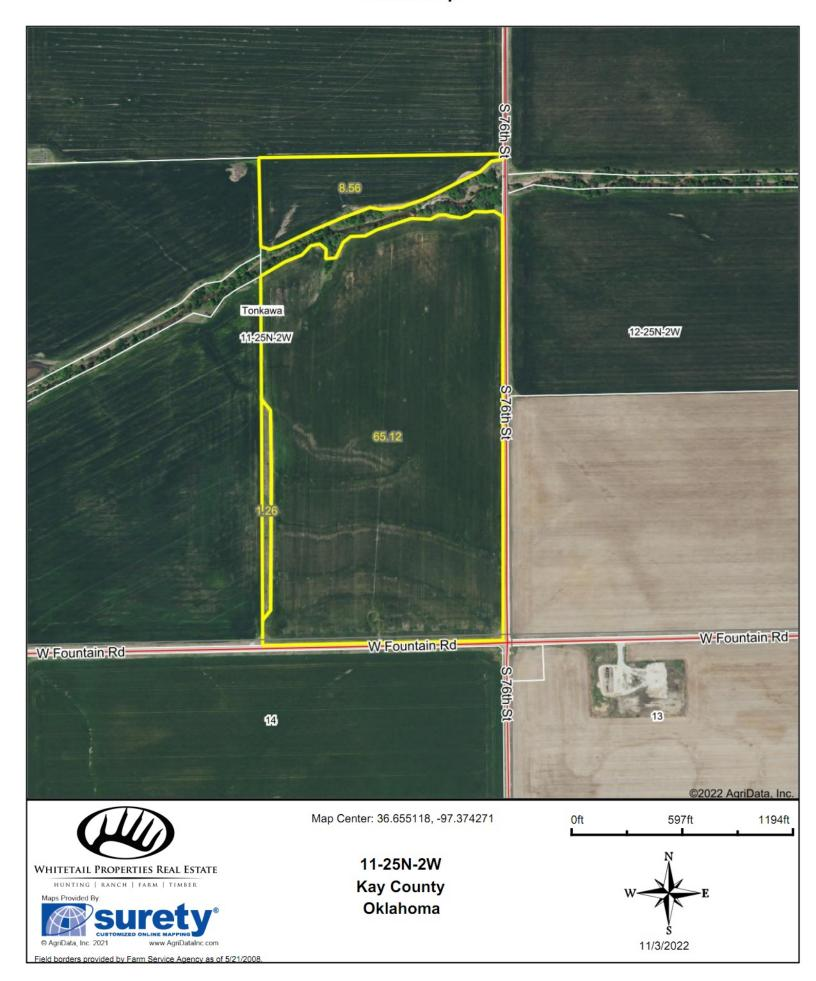
Oklahoma U.S. Department of Agriculture Prepared: 10/28/22 7:42 AM

KayFarm Service AgencyCrop Year:2023

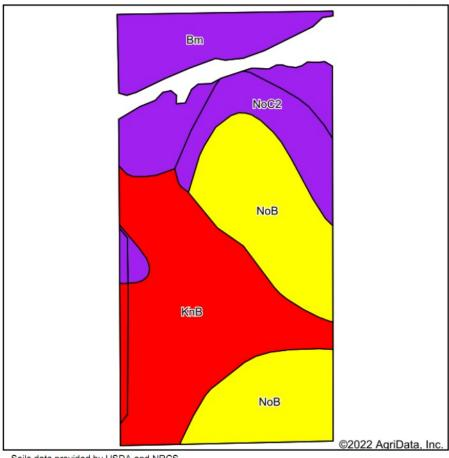
Report ID: FSA-156EZ Abbreviated 156 Farm Record Page: 2 of 2

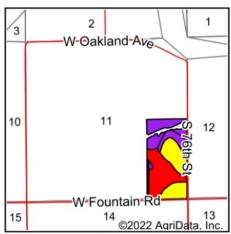
DISCLAIMER: This is data extracted from the web farm database. Because of potential messaging failures in MIDAS, this data is not guaranteed to be an accurate and complete representation of data contained in the MIDAS system, which is the system of record for Farm Records.

Aerial Map



Soils Map





Oklahoma State:

County: Kay

11-25N-2W Location: Township: Tonkawa 74.94 Acres: Date: 11/3/2022







Soils data provided by USDA and NRCS.

Area Symbol: OK071, Soil Area Version: 18							
Code	Soil Description	Acres	Percent of field	NCCPI Overall Legend	*n NCCPI Overall	*n NCCPI Corn	*n NCCPI Soybeans
KnB	Kirkland silt loam, 1 to 3 percent slopes	27.11	36.2%		43	30	42
NoB	Milan loam, 1 to 3 percent slopes	24.04	32.1%		63	53	63
Bm	Brewer silty clay loam, 0 to 1 percent slopes, rarely flooded	16.42	21.9%		58	49	58
NoC2	Milan loam, 3 to 5 percent slopes, eroded	7.37	9.8%		59	52	59
	Weighted Averag					*n 43.7	*n 53.9

^{*}n: The aggregation method is "Weighted Average using all components"