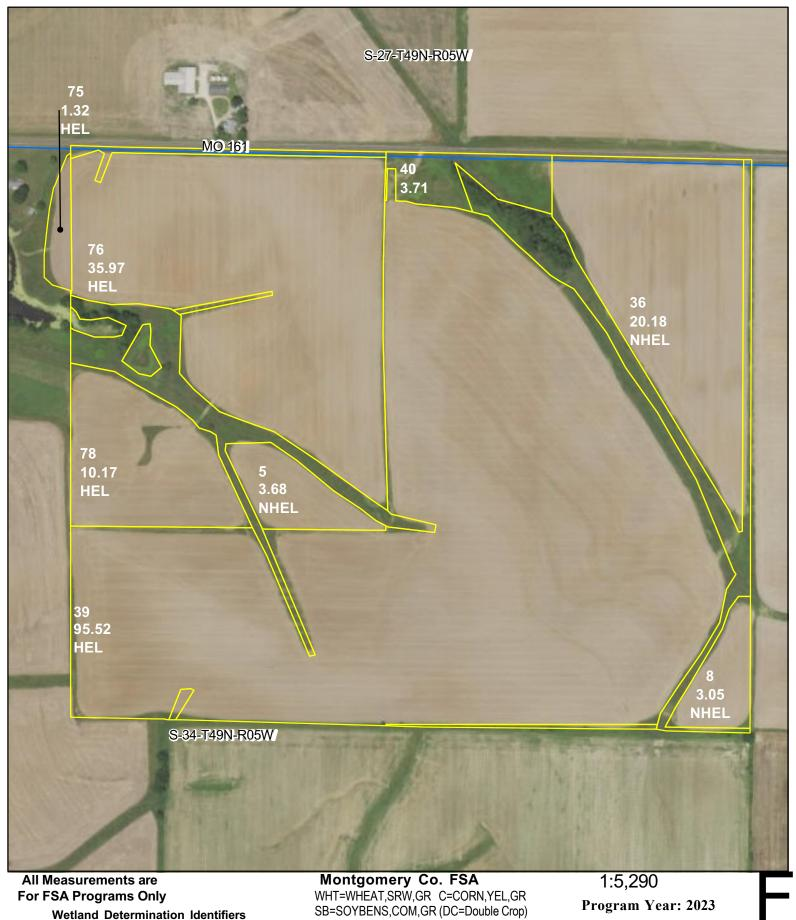
FSA INFO PACKET





- & Restricted Use
- Exempt from Conservation Compliance Provisions

Disclaimer: Wetland identifiers do not represent the size, shape or specific determination of the area.

Refer to your original determination (CPA-026 and attached maps) for exact wetland boundaries and determinations, or contact NRCS.

WHT=WHEAT,SRW,GR C=CORN,YEL,GR SB=SOYBENS,COM,GR (DC=Double Crop) MILO=SORGH,GRS,GR ALF-ALFALFA,FG MXG=MIXFG,IGS(cool) NSG=MIXFG,NSG(warm) FG=FORAGE HAY GZ=GRAZED T31=MIXFG,IGS,TIMBER CO-COVER CROP

*ALL NON-IRRIGATED UNLESS NOTATED ON MAP
*Unless notated on Map

Created: 11/2/2022 Flown: 2022-6-16

plss



Farm 6304 Tract 10786 MISSOURI

MONTGOMERY

USDA United States Department of Agriculture Farm Service Agency

Abbreviated 156 Farm Record

FARM: 6304

Prepared: 11/7/22 2:24 PM CST

Crop Year: 2023

Operator Name

Form: FSA-156EZ

: RUETHER BROS & SONS FARMS LLC

CRP Contract Number(s)

See Page 2 for non-discriminatory Statements.

: None

Recon ID

: 29-139-2014-49

Transferred From

: None

ARCPLC G/I/F Eligibility

Eligible

Farm Land Data									
Farmland	Cropland	DCP Cropland	WBP	WRP	CRP	GRP	Sugarcane	Farm Status	Number Of Tracts
189.75	173.60	173.60	0.00	0.00	0.00	0.00	0.00	Active	1
State Conservation	Other Conservation	Effective DCP Cropland	Double Cropped		MPL	Acre Election	EWP	DCP Ag.Rel. Activity	Broken From Native Sod
0.00	0.00	173.60	16.61		0.00		0.00	0.00	0.00

Crop Election Choice						
ARC Individual	ARC County	Price Loss Coverage				
None	CORN, SOYBN	None				

DCP Crop Data								
Crop Name	Base Acres		PLC Yield	HIP				
Corn	92.75	0.00	152	0				
Soybeans	92.75	0.00	47	0				

TOTAL 185.50 0.00

NOTES

Tract Number : 10786

Description :

FSA Physical Location : MISSOURI/MONTGOMERY

ANSI Physical Location : MISSOURI/MONTGOMERY

BIA Unit Range Number :

HEL Status : HEL field on tract. Conservation system being actively applied

Wetland Status : Wetland determinations not complete

WL Violations : None

Owners : DELORES IDA BOEHME

Other Producers : None Recon ID : None

Tract Land Data								
Farm Land	Cropland	DCP Cropland	WBP	WRP	CRP	GRP	Sugarcane	
189.75	173.60	173.60	0.00	0.00	0.00	0.00	0.00	
State Conservation	Other Conservation	Effective DCP Cropland	Double Cropped	MPL	EWP	DCP Ag. Rel Activity	Broken From Native Sod	
0.00	0.00	173.60	16.61	0.00	0.00	0.00	0.00	

DCP Crop Data							
Crop Name	Base Acres	CCC-505 CRP Reduction Acres	PLC Yield				
Corn	92.75	0.00	152				

MISSOURI

MONTGOMERY

Form: FSA-156EZ

SDA United States Department of Agriculture Farm Service Agency

Farm Service Agency

Abbreviated 156 Farm Record

FARM: 6304

Prepared: 11/7/22 2:24 PM CST

Crop Year: 2023

Tract 10786 Continued ...

Soybeans 92.75 0.00 47

TOTAL 185.50 0.00

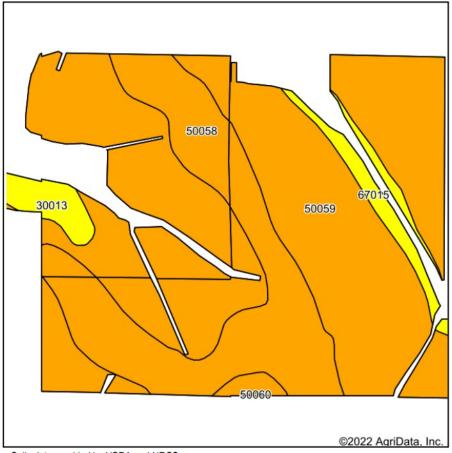
NOTES

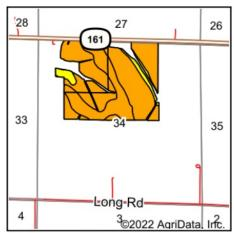
In accordance with Federal civil rights law and U.S. Department of Agriculture (USDA) civil rights regulations and policies, the USDA, its Agencies, offices, and employees, and institutions participating in or administering USDA programs are prohibited from discriminating based on race, color, national origin, religion, sex, gender identity (including gender expression), sexual orientation, disability, age, marital status, family/parental status, income derived from a public assistance program, political beliefs, or reprisal or retaliation for prior civil rights activity, in any program or activity conducted or funded by USDA (not all bases apply to all programs). Remedies and complaint filing deadlines vary by program or incident.

Persons with disabilities who require alternative means of communication for program information (e.g., Braille, large print, audiotape, American Sign Language, etc.) should contact the responsible Agency or USDA's TARGET Center at (202) 720-2600 (voice and TTY) or contact USDA through the Federal Relay Service at (800) 877-8339. Additionally, program information may be made available in languages other than English.

To file a program discrimination complaint, complete the USDA Program Discrimination Complaint Form, AD-3027, found online at http://www.ascr.usda.gov/complaint_filing_cust.html and at any USDA office or write a letter addressed to USDA and provide in the letter all of the information requested in the form. To request a copy of the complaint form, call (866) 632-9992. Submit your completed form or letter to USDA by: (1) mail: U.S. Department of Agriculture Office of the Assistant Secretary for Civil Rights 1400 Independence Avenue, SW Washington, D.C. 20250-9410; (2) fax: (202) 690-7442; or (3) e-mail: program_intake@usda.gov. USDA is an equal opportunity provider, employer, and lender.

Soils Map





State: Missouri
County: Montgomery
Location: 34-49N-5W
Township: Montgomery

Acres: 171.54
Date: 11/3/2022







Soils data provided by USDA and NRCS.

Area S	ymbol: MO139, Soil Area Version: 21						
Code	Soil Description	Acres	Percent of field	NCCPI Overall Legend	*n NCCPI Overall	*n NCCPI Corn	*n NCCPI Soybeans
50059	Mexico silt loam, 1 to 4 percent slopes, eroded	116.79	68.1%		72	72	54
50058	Mexico silt loam, 0 to 2 percent slopes	43.91	25.6%		75	75	60
67015	Belknap silt loam, 1 to 3 percent slopes, frequently flooded	6.26	3.6%		62	61	60
30013	Armster clay loam, 5 to 9 percent slopes, severely eroded	4.58	2.7%		61	61	44
	•			Weighted Average	*n 72.1	*n 72.1	*n 55.5

^{*}n: The aggregation method is "Weighted Average using all components"

Aerial Map

