## **FSA INFO PACKET**





RANCHANDFARMAUCTIONS.COM



### All Measurements are For FSA Programs Only

#### Wetland Determination Identifiers

- **Restricted Use**
- Limited Restrictions
- Exempt from Conservation Compliance Provisions

Disclaimer: Wetland identifiers do not represent the size, shape or specific determination of the area. Refer to your original determination (CPA-026 and attached maps) for exact wetland boundaries and determinations, or contact NRCS.

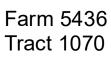
## Macon Co. FSA

C=CORN-YEL-GR O=OATS-SPR-GR SB=SOYBN-COM-GR MILO=SORGH-GRS-GR WHT=WHEAT-SRW-GR ALF=ALFAL-FG P=MIXFG-IGS-GZ H=MIXFG-IGS-FG CCC=COVRC-CEG-CO LS=MIXFG-IGS-LS \*Unless notated on Map

## 1:4,400

Program Year: 2023 Created: 9/9/2022 Flown: 2020-06-24





#### MISSOURI MACON

#### Form: FSA-156EZ

See Page 2 for non-discriminatory Statements.



# FARM : 5436 Prepared : 10/26/22 3:26 PM CST Crop Year : 2023

Abbreviated 156 Farm Record

Operator Name	:	BRIAN SHRAMEK FARMS
CRP Contract Number(s)	:	None
Recon ID	:	None
Transferred From	:	None
ARCPLC G/I/F Eligibility	:	Eligible

	Farm Land Data								
Farmland	Cropland	DCP Cropland	WBP	WRP	CRP	GRP	Sugarcane	Farm Status	Number Of Tracts
139.52	132.04	132.04	0.00	0.00	0.00	0.00	0.00	Active	1
State Conservation	Other Conservation	Effective DCP Cropland	Double	Cropped	MPL	Acre Election	EWP	DCP Ag.Rel. Activity	Broken From Native Sod
0.00	0.00	132.04	0.	00	0.00		0.00	0.00	0.00

Crop Election Choice					
ARC Individual	ARC County	Price Loss Coverage			
None	None	SOYBN			

DCP Crop Data							
Crop Name         Base Acres         CCC-505 CRP Reduction Acres         PLC Yield         HIF							
Soybeans	90.00	0.00	30				
TOTAL	90.00	0.00					

NOTES
-------

Tract Number	:	1070
Description	:	G11 S35 T57 R16
FSA Physical Location	:	MISSOURI/MACON
ANSI Physical Location	:	MISSOURI/MACON
BIA Unit Range Number	:	
HEL Status	:	HEL field on tract. Conservation system being actively applied
Wetland Status	:	Wetland determinations not complete
WL Violations	:	None
Owners	:	GLOBAL INVESTMENT PROPERTIES LLC
Other Producers	:	None
Recon ID	:	None

Tract Land Data							
Farm Land	Cropland	DCP Cropland	WBP	WRP	CRP	GRP	Sugarcane
139.52	132.04	132.04	0.00	0.00	0.00	0.00	0.00
State Conservation	Other Conservation	Effective DCP Cropland	Double Cropped	MPL	EWP	DCP Ag. Rel Activity	Broken From Native Sod
0.00	0.00	132.04	0.00	0.00	0.00	0.00	0.00

DCP Crop Data					
Crop Name	Base Acres	CCC-505 CRP Reduction Acres	PLC Yield		
Soybeans	90.00	0.00	30		
TOTAL	90.00	0.00			

Form: FSA-156EZ



A United States Department of Agriculture Farm Service Agency

Abbreviated 156 Farm Record

FARM: 5436 Prepared: 10/26/22 3:26 PM CST Crop Year: 2023

Tract 1070 Continued ...

#### NOTES

In accordance with Federal civil rights law and U.S. Department of Agriculture (USDA) civil rights regulations and policies, the USDA, its Agencies, offices, and employees, and institutions participating in or administering USDA programs are prohibited from discriminating based on race, color, national origin, religion, sex, gender identity (including gender expression), sexual orientation, disability, age, marital status, family/parental status, income derived from a public assistance program, political beliefs, or reprisal or retaliation for prior civil rights activity, in any program or activity conducted or funded by USDA (not all bases apply to all programs). Remedies and complaint filing deadlines vary by program or incident.

Persons with disabilities who require alternative means of communication for program information (e.g., Braille, large print, audiotape, American Sign Language, etc.) should contact the responsible Agency or USDA's TARGET Center at (202) 720-2600 (voice and TTY) or contact USDA through the Federal Relay Service at (800) 877-8339. Additionally, program information may be made available in languages other than English.

To file a program discrimination complaint, complete the USDA Program Discrimination Complaint Form, AD-3027, found online at <a href="http://www.ascr.usda.gov/complaint\_filing\_cust.html">http://www.ascr.usda.gov/complaint\_filing\_cust.html</a> and at any USDA office or write a letter addressed to USDA and provide in the letter all of the information requested in the form. To request a copy of the complaint form, call (866) 632-9992. Submit your completed form or letter to USDA by: (1) mail: U.S. Department of Agriculture Office of the Assistant Secretary for Civil Rights 1400 Independence Avenue, SW Washington, D.C. 20250-9410; (2) fax: (202) 690-7442; or (3) e-mail: program.intake@usda.gov</a>. USDA is an equal opportunity provider, employer, and lender.

## **Aerial Map**





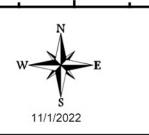
S AgriData, Inc. 2021

Map Center: 39.708185, -92.656573

Oft

898ft

35-57N-16W Macon County Missouri

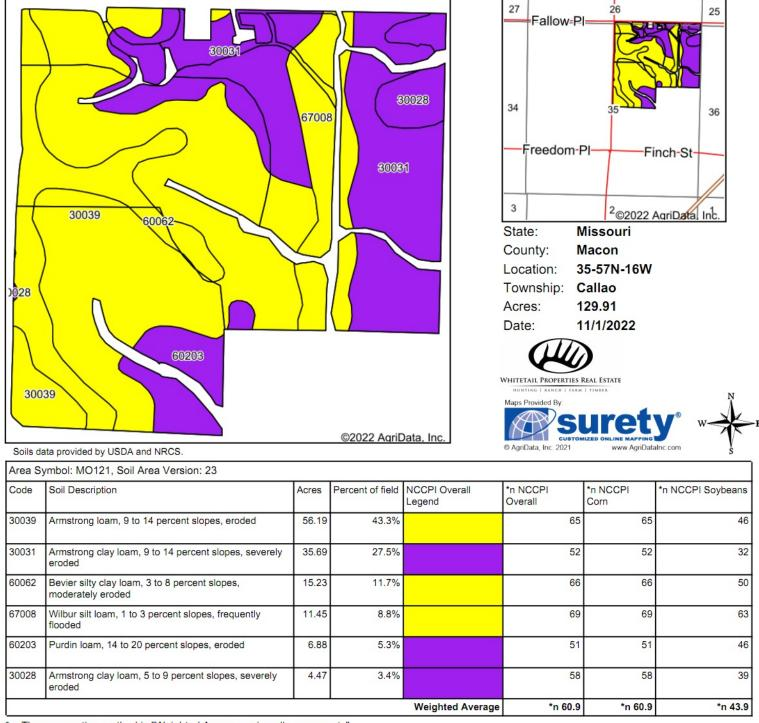


449ft

Field borders provided by Farm Service Agency as of 5/21/2008.

www.AgriDataInc.com

## Soils Map



\*n: The aggregation method is "Weighted Average using all components"