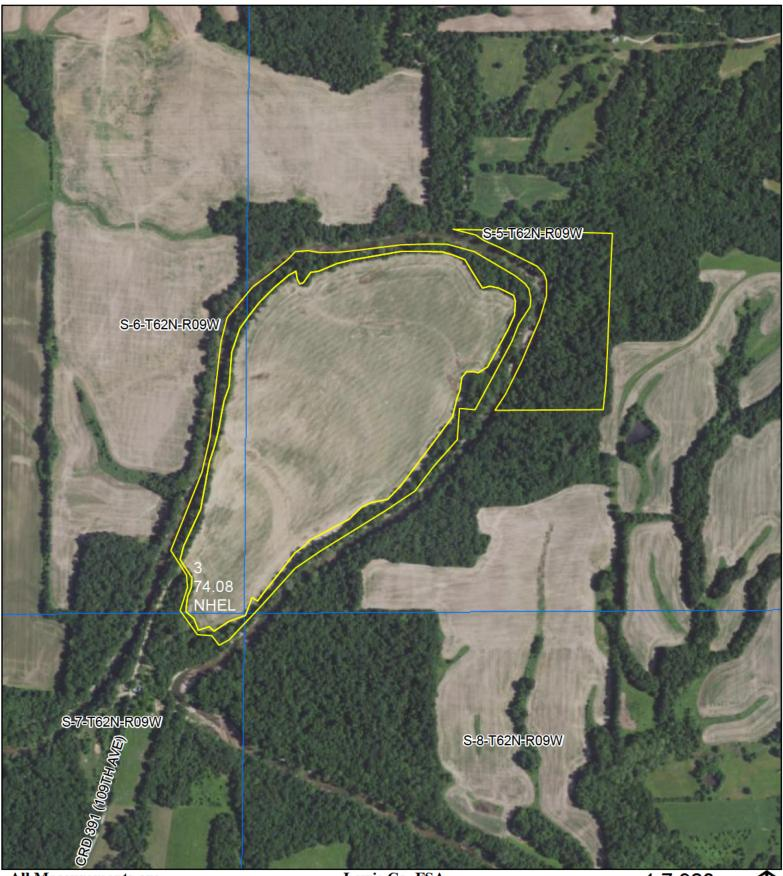
FSA INFO PACKET





RANCHANDFARMAUCTIONS.COM



All Measurements are For FSA Programs Only Wetland Determination Identifiers

- Restricted Use
- Limited Restrictions

Exempt from Conservation Compliance Provisions Disclaimer: Wetland identifiers do not represent the size, shape or specific determination of the area. Refer to your original determination (CPA-026 and attached maps) for exact wetland boundaries and determinations, or contact NRCS.

Lewis Co. FSA

wht = wheat-srw-gr corn = corn-yel-gr SB = soybn-com-gr Hay=mixfg-fg Past or GZ= mixgfg-gz AGM = mixfg-agm-fg TP=TimberPast-Grass-FTA-Graze-31 All flds NI unless notated *Unless notated on Map

1:7,920 **Program Year: 2022** Created: 7/27/2022 Flown: 2020-06-17 clu crp Farm 5396 plss Tract 11573

MISSOURI LEWIS

Form: FSA-156EZ

See Page 2 for non discriminatory Statements



United States Department of Agriculture Farm Service Agency

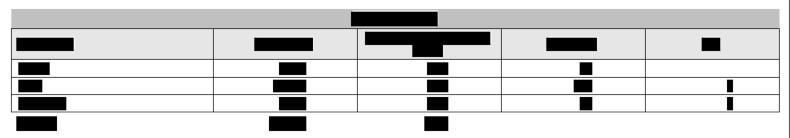
FARM : 5396 Prepared : 10/27/22 11:13 AM CST Crop Year : 2023

Abbrevlated 156 Farm Record

Operator Name	:	
CRP Contract Number(s)	:	None
Recon ID	:	29-111-2022-91
Transferred From	:	None
ARCPLC G/I/F Eligibility	:	Egbe

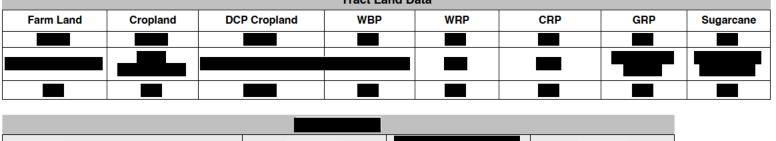
					Farm Land	Data				
Farm	nland	Cropland	DCP Cropland	WBP	WRP	CRP	GRP	Sugarcane	Farm Status	Number Of Tracts






NOTES

Tract Number	+	11419
Description	:	
FSA Physical Location	:	MISSOURI/CLARK
ANSI Physical Location	:	MISSOURI/CLARK
BIA Unit Range Number	:	
HEL Status	:	HEL fed on tract. Conservat on system be ng act ve y app ed
Wetland Status	:	Wet and determ nat ons not comp ete
WL Violations	:	None
Owners	:	
Other Producers	:	BL LUTTRULL INC, BKL FARMS INC
Recon ID	:	29-111-2021-61
		Tract Land Data





Tract Number	:	11573
Description	:	
FSA Physical Location	:	MISSOURI/LEWIS
ANSI Physical Location	:	MISSOURI/LEWIS
BIA Unit Range Number	:	
HEL Status	:	HEL determ nat ons not comp eted for a feds on the tract
Wetland Status	:	Wet and determ nat ons not comp ete
WL Violations	:	None
Owners	:	GLOBAL INVESTMENT PROPERTIES LLC
Other Producers	:	BL LUTTRULL INC
Recon ID	:	29-111-2022-90

			Tract Land D	ata			
Farm Land	Cropland	DCP Cropland	WBP	WRP	CRP	GRP	Sugarcane
105.09	74.08	74.08	0.00	0.00	0.00	0.00	0.00
State Conservation	Other Conservation	Effective DCP Cropland	Double Cropped	MPL	EWP	DCP Ag. Rel Activity	Broken From Native Sod
0.00	0.00	74.08	0.00	0.00	0.00	0.00	0.00

DCP Crop Data						
Crop Name	Base Acres	CCC-505 CRP Reduction Acres	PLC Yield			
Wheat	8.07	0.00	44			
Corn	40.01	0.00	137			
Soybeans	3.99	0.00	44			
TOTAL	52.07	0.00				

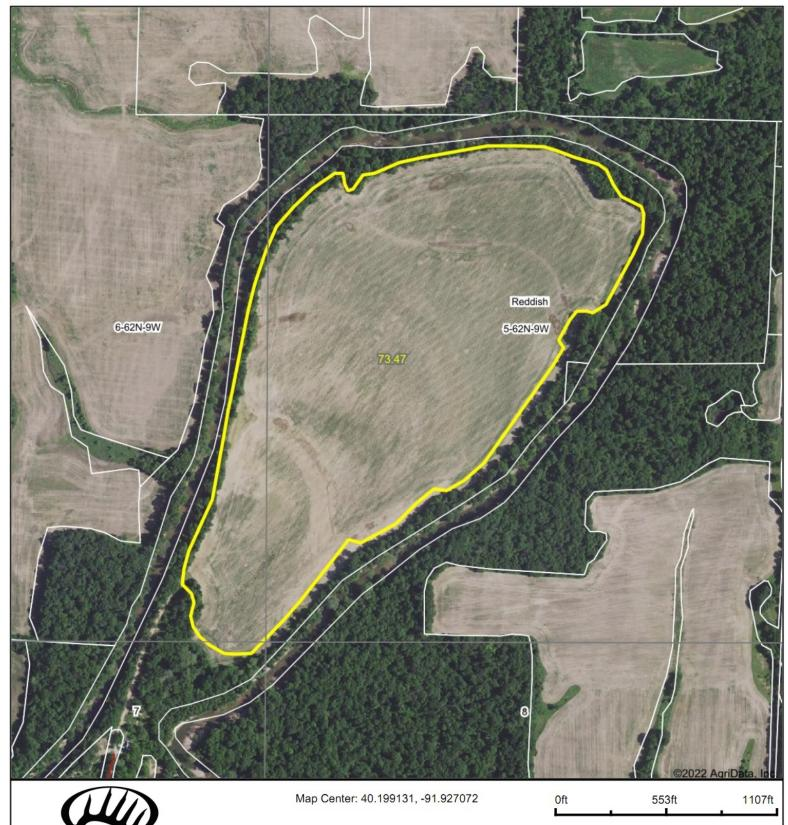
NOTES

In accordance with Federal civil rights law and U S Department of Agriculture (USDA) civil rights regulations and policies the USDA its Agencies offices and employees and institutions participating in or administering USDA programs are prohibited from discriminating based on race color national origin religion sex gender identity (including gender expression) sexual orientation disability age marital status family/parental status income derived from a public assistance program political beliefs or reprisal or retaliation for prior civil rights activity in any program or activity conducted or funded by USDA (not all bases apply to all programs). Remedies and complaint filing deadlines vary by program or incident

Persons with disabilities who require alternative means of communication for program information (e g Braille large print audiotape American Sign Language etc.) should contact the responsible Agency or USDA's TARGET Center at (202) 720-2600 (voice and TTY) or contact USDA through the Federal Relay Service at (800) 877-8339 Additionally program information may be made available in languages other than English

To file a program discrimination complaint complete the USDA Program Discrimination Complaint Form AD-3027 found online at http://www.ascr.usda.gov/complaint_filing_cust.html and at any USDA office or write a letter addressed to USDA and provide in the letter all of the information requested in the form. To request a copy of the complaint form call (866) 632-9992 Submit your completed form or letter to USDA by: (1) mail: US Department of Agriculture Office of the Assistant Secretary for Civil Rights 1400 Independence Avenue SW Washington D C 20250-9410; (2) fax: (202) 690-7442; or (3) e-mail: program intake @usda.gov USDA is an equal opportunity provider employer and lender

Aerial Map



5-62N-9W Lewis County Missouri



Field borders provided by Farm Service Agency as of 5/21/2008.

=

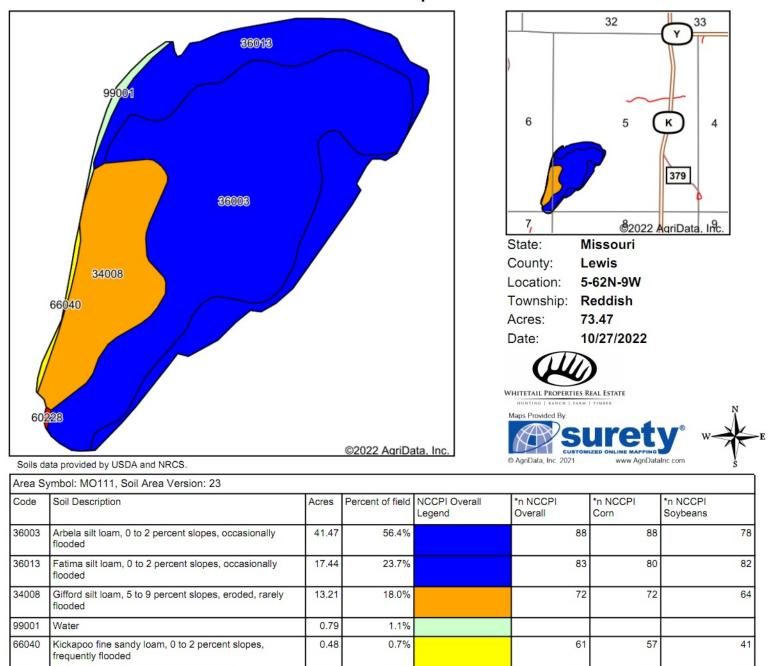
AgriDataInc.com

WHITETAIL PROPERTIES REAL ESTATE

HUNTING | RANCH | FARM | TIMBER

© AgriData, Inc. 2021

Soils Map



0.08

0.1%

Weighted Average

37

*n 82.8

37

*n 82

23

*n 75.3

*n: The aggregation method is "Weighted Average using all components"

Vanmeter silt loam, 14 to 25 percent slopes

60228